#### 1) SERVICE SPECIFICATION

Route: 1 & N1 Contract Reference: QC84501

This Service Specification forms section 7 of the ITT and should be read in conjunction with the ITT document, Version 2.0, dated 5<sup>th</sup> March 2021.

You are formally invited to tender for the provision of the bus service detailed below and in accordance with this Service Specification. Tenderers must ensure that a Compliant Tender is submitted, and this will only be considered for evaluation if all parts of the Tender documents, as set out in Section 11, have been received by the Corporation by the Date of Tender. The Tender must be fully completed in the required format, in accordance with the Instructions to Tenderers. A Compliant Tender must comply fully with the requirements of the Framework Agreement; adhere to the requirements of the Service Specification.

Terminus Points - Route No. 1	Hampstead Heath, South End Green and
	Canada Water Bus Station
Terminus Points - Route No. N1	Tottenham Court Road Station,
	New Oxford Street/Earnshaw Street and
	Thamesmead, Titmuss Avenue/Disraeli Close
Contract Basis	Incentivised
Commencement Date	Saturday 30/09/2023
End Date	Friday 27/09/2030
Early Termination Date	Friday 01/10/2027
Subject to minimum10 months notice	
Vehicle Type	87 capacity, dual door, double deck vehicles
Current Maximum Approved	10.4 metres long and 2.55 metres wide
Dimensions	
New Vehicle Price Mandatory	Yes
Zero Emission Price Required	Yes
Advertising Rights	Operator
Minimum Performance Standard -	Average Excess Wait Time -
Route No. 1	No more than 1.30 minutes
Minimum Operated Mileage	No less than 98%
Standard - Route No. 1	
Minimum Performance Standard -	Departing on Time - No less than 88%
Route No. N1	
Minimum Operated Mileage	No less than 99%
Standard - Route No. N1	

The Date of Tender for this ITT is:

No later than 12 Noon on Tuesday 4th October 2022.

## **SERVICE SPECIFICATION**

- 1) SERVICE SPEC ROUTE SPECIFICATION INFORMATION
- 2) NOTES
- 3) SCHEDULE REQUIREMENTS & PINCHPOINTS
- 4) OPERATIONAL CONSIDERATIONS
- 5) ROUTE RECORD, CURRENT PERFORMANCE, QSI BY TIME OF DAY, IBUS MILEAGE & QSI POINTS

#### 2) NOTES

#### **Proposed Changes:**

At this time, no changes are proposed to the existing service for introduction prior to the commencement of the new Route Agreement for Route Nos. 1 & N1.

Tenderers should note that the following alterations are proposed as part of this Service Specification for introduction with the new Route Agreement:

#### Route No. 1

- Route No. 1 is re-structured to operate between Hampstead Heath, South End Green and Canada Water Bus Station.
- Route No. 1 is extended from Holborn Station to Hampstead Heath, South End Green via Route No. 168 routeing.
- The section of routeing between Holborn Station and Tottenham Court Road Station, New Oxford Street/Earnshaw Street is withdrawn.
- Please see Section 5 for a full list of streets traversed and standing arrangements.
- Mondays to Saturdays daytime frequencies are increased from every 10 minutes to every 8-9 minutes (7 buses per hour).
- Ex Hampstead Heath, South End Green, the one Mondays to Fridays PM peak flow journey specified to provide a frequency of every 8-9 minutes (7 buses per hour) between 1650 and 1750 is withdrawn.
- Ex Canada Water Bus Station, the one Mondays to Fridays AM peak flow journey specified to provide a frequency of every 8-9 minutes (7 buses per hour) between 0720 and 0820 is withdrawn.
- Ex Grange Road, Dunton Road, the Mondays to Fridays Schooldays afternoon journey at 1512 is withdrawn.
- Ex Hampstead Heath, South End Green, departures are back projected from Holborn Station.
- Route No. 168 departure times were used as a guide to determine Route No. 1 departure times.
- Ex Hampstead Heath, South End Green, the first departure is re-timed 25 minutes earlier after back projection.
- Ex Canada Water Bus Station, the first departure is re-timed from 0500 to 0530 on Mondays to Fridays and from 0600 to 0530 on Sundays.
- Ex Canada Water Bus Station, the last departure is re-timed from 0025 to 0015.
- Ex Canada Water Bus Station, first departures on Mondays to Saturdays and Sundays are standardised for a standardised nightly service.

#### 2) NOTES - continued

#### **Proposed Changes (continued):**

#### Route No. N1

- Ex Tottenham Court Road Station, New Oxford Street, the first departure is retimed from 0025 to 0050 and the last departure is re-timed from 0525 to 0450 to remove the overlap with Route No. 1 over the common section of routeing.
- Ex Thamesmead, Disraeli Close, the first departure is re-timed from 0020 to 2400 to improve the interface with Route No. 1 over the common section of routeing.
- Ex Thamesmead, Disraeli Close, the last departure is re-timed from 0450 to 0430 to remove the overlap with Route No. 1 over the common section of routeing.

#### Route Nos. 1 & N1

- The Minimum Performance Standard is revised.
- The alterations will be introduced as part of a package of network changes.

The Ultra Low Emission Zone (ULEZ) currently covers Central London and replaced the T-Charge (toxicity) on 8<sup>th</sup> April 2019. It operates 24 hours a day, 7 days a week, every day of the year except Christmas Day (25<sup>th</sup> December).

On 25<sup>th</sup> October 2021, the Ultra Low Emission Zone (ULEZ) expanded from Central London to create a single larger zone bounded by the North Circular Road (A406) and South Circular Road (A205). The North and South Circular Roads themselves are not included in the zone. Route Nos. 1 & N1 operate in the Ultra Low Emission Zone (ULEZ).

The Congestion Charge zone covers the area within the London Inner Ring Road which includes the City of London and the West End and operates between 0700 and 1800 on weekdays and between 1200 and 1800 on weekends and bank holidays except between Christmas Day and New Year's Day bank holiday inclusive. Route Nos. 1 & N1 operate in the Congestion Charge zone. All double deck buses operating for TfL within the Congestion Charge zone must be hybrid (meeting Euro VI emissions standards) or zero emission (at tailpipe).

 Tenderers must identify the cost of the Nightly element of this service separately.

#### 2) NOTES - continued

# Tenderers should provide the following prices based on a 7 year fixed term contract:

1. Annual Zero Emission

For zero emission submissions, Tenderers should outline the strategy they would adopt for recharging battery electric and/or refuelling hydrogen buses, together with any other operational and infrastructure assumptions, within the tender submission.

# Tenderers are encouraged to offer alternative vehicle options in accordance with Part 9 of their tender, including but not limited to:

- 1. Vehicles that offer genuine increased capacity and are certified as such.
- 2. Existing zero emission vehicles or vehicles to a minimum of Euro VI emissions standards which are no greater than eight years old at contract commencement for the full contract term, with an early termination date on or prior to the Friday closest to the fourth anniversary of the Route Agreement commencement date, subject to a minimum of 10 months notice. Please note that existing diesel vehicles will NOT be considered for routes which are already operated by hybrid or zero emission vehicles.
- 3. Existing zero emission vehicles or vehicles to a minimum of Euro VI emissions standards which are no greater than ten years old at contract commencement for a 5 year contract term, with an early termination date on or prior to the Friday closest to the third anniversary of the Route Agreement commencement date, subject to a minimum of 10 months notice. Please note that existing diesel vehicles will NOT be considered for routes which are already operated by hybrid or zero emission vehicles.

If submitting bids based on electric vehicles, Tenderers are reminded of the revised charging equipment specification requirement applicable from Tranche 726.

Tenderers are reminded that a price submitted for this Route Agreement will be subject to the revised CPA formula of 85% CPI (12 rolling months) and 15% fixed.

The welfare of bus drivers during their working day is essential and appropriate locations for sign-on/off as well as meal reliefs should be identified with the bid. These locations should have appropriate facilities available for drivers at the beginning and end of shifts to carry out their duties (including fitness for duty). For breaks and periods of rest between work there should be appropriate toilet provision (including the availability, condition and cleanliness) and suitable locations to take a break. Whilst the obligation to provide suitable facilities remains with the Tenderer, if there are any risks in not being able to supply these, the Tenderer must make LBSL aware in their bid or at any later stage when this becomes apparent.

### 3) SCHEDULE REQUIREMENTS & PINCHPOINTS

#### 3.1) MONDAY TO FRIDAY SCHEDULE REQUIREMENTS & PINCHPOINTS

Hampstead He	eath, South End	Green to	Canada Water	Bus Station to			
Canada Water	Bus Station		Hampstead He	ath, South End	Green		
First departure	no later than 0	500.	First departure	no later than 05	530.		
0455 - 0615	Every 15 minu	tes	0525 - 0600	Every 15 minu	ites		
0616 - 0650	Every 12 minu	tes	0601 - 0625	Every 12 minutes			
0651 - 0720	Every 10 minu	tes	0626 - 0655	Every 10 minu	ites		
0721 - 1935	Every 8-9 min	nutes	0656 - 1850	Every 8-9 mi	nutes		
	(7 buses per h	our)		(7 buses per h	our)		
1936 - 2035	Every 10 minu	tes	1851 - 1950	Every 10 minu	ıtes		
2036 - 0005	Every 12 minu	tes	1951 - 0020	Every 12 minu	ıtes		
Last departure	no earlier than	2400.	Last departure	no earlier than	0015.		
<b>Pinchpoints</b>							
Elephant &	0730 - 0800	10 minutes	Euston	0720 - 0750	10 minutes		
Castle,	0801 - 0900	9 minutes	Station,	0751 - 0900	9 minutes		
London Road	1455 - 1630	9 minutes	Eversholt Street	1455 - 1630 9 minute			

# 3.2) SATURDAY AND GOOD FRIDAY SCHEDULE REQUIREMENTS & PINCHPOINTS

	<u> </u>									
Hampstead He	eath, South End	Green to	Canada Water	Bus Station to						
Canada Water	Bus Station		Hampstead He	ath, South End	Green					
First departure	no later than 0	500.	First departure	no later than 05	530.					
0455 - 0645	Every 15 minu	tes	0525 - 0630	Every 15 minu	ites					
0646 - 0820	Every 12 minu	tes	0631 - 0755	Every 12 minu	ites					
0821 - 0850	Every 10 minu	tes	0756 - 0825	Every 10 minu	ites					
0851 - 1835	Every 8-9 min	utes	0826 - 1750	Every 8-9 min	utes					
	(7 buses per h	our)		(7 buses per h	our)					
1836 - 1935	Every 10 minu	tes	1751 - 1850	Every 10 minutes						
1936 - 0005	Every 12 minu	tes	1851 - 0020	- 0020 Every 12 minutes						
Last departure	no earlier than	2400.	Last departure	no earlier than	0015.					
<b>Pinchpoints</b>										
Elephant &	0900 - 0930	10 minutes	Euston	0910 - 1110	9 minutes					
Castle,	0931 - 1105	9 minutes	Station,							
London Road			Eversholt							
			Street							

#### 3) SCHEDULE REQUIREMENTS & PINCHPOINTS - continued

# 3.3) SUNDAY AND PUBLIC HOLIDAYS (EXCEPT GOOD FRIDAY AND CHRISTMAS DAY) SCHEDULE REQUIREMENTS & PINCHPOINTS

Hampstead He	ath, South End	Green to	Canada Water	Bus Station to				
Canada Water	Bus Station		Hampstead He	ath, South End	Green			
First departure	no later than 0	500.	First departure	no later than 05	530.			
0455 - 0700	Every 20 minu	ites	0525 - 0650	Every 20 minutes				
0701 - 0800	Every 15 minu	ites	0651 - 0750	Every 15 minutes				
0801 - 0005	Every 12 minu	ites	0751 - 0020	Every 12 minutes				
Last departure	no earlier than	2400.	Last departure no earlier than 0015.					
<b>Pinchpoints</b>								
Elephant &	1005 - 1140	12 minutes	Euston	1010 - 1145	12 minutes			
Castle,			Station,					
London Road			Eversholt					
			Street					

Tenderers must identify the cost of the Boxing Day element of this service separately.

#### 3.4) NIGHTLY SCHEDULE REQUIREMENTS

Tottenham Court Road Station,	Thamesmead, Disraeli Close to
New Oxford Street to	Tottenham Court Road Station,
Thamesmead, Titmuss Avenue	Earnshaw Street
First departure no later than 0050.	First departure no later than 2400.
0045 - 0455 Every 30 minutes	2355 - 0435 Every 30 minutes
Last departure no earlier than 0450.	Last departure no earlier than 0430.

Tenderers must identify the cost of the Nightly element of this service separately.

#### 4) OPERATIONAL CONSIDERATIONS

- 4.1) Route No. 1 should interwork with Route No. N1 to form a seamless 24 hour service between Holborn Station and Surrey Quays Station.
- 4.2) Route No. 1 should interwork with Route No. 68 between Euston Station, Eversholt Street and Elephant & Castle, London Road during all periods apart from the Mondays to Fridays peaks.
- 4.3) Route Nos. 1 & N1 could suffer from unpredictable traffic delays in the Camden Town, Euston, Aldwych, Waterloo, Elephant & Castle and Canada Water areas.
- 4.4) The Aylesbury Estate in Walworth is one of the largest public housing estates in Europe and covers an area of more than 28 hectares. The Aylesbury Estate is currently undergoing major regeneration involving the phased demolition of all existing buildings and new-build re-development, increasing density from 2,758 homes to over 4,200 homes. There will also be a new library, new community centres, a new health centre, a new early years facility, sport facilities and new public spaces, squares and play parks. Construction work commenced in 2010 and will be carried out in four phases, leading to an incremental decant and demolition of the estate, with the overall regeneration estimated to be completed in 2036. This is expected to increase demand on the bus network in the surrounding area.
- The Heygate Estate was a large housing estate in Walworth comprising of 4.5) 1,214 homes in close proximity to Aylesbury Estate. The Heygate Estate was demolished between April 2011 and July 2014 as part of the urban regeneration of the Elephant & Castle area. The wider redevelopment of Elephant and Castle will provide a diverse new town centre incorporating housing (at least 5,000 new and replacement homes are being built), restaurants, shops, a university, workspace, leisure and cultural facilities, transport infrastructure and acres of new public realm. The two main developments at the heart of the regeneration are Elephant Park and the new town centre which will replace the Elephant and Castle shopping centre. Elephant Park is a mixed-use development and construction commenced in July 2014. There will be around 3,000 new homes (including the recently completed Trafalgar Place, South Gardens and West Grove) and a major new central London park. The first part of the park is already open and work is progressing on the next phase of the development which will provide around 50 new shops, restaurants and cafes. Completion will be in 2025. The new town centre is being brought forward in three main phases. The first phase has already completed at Elephant Central. The second phase commenced with the demolition of the existing shopping centre site in October 2020 and construction on site is now underway, targeted to complete in 2026. The third phase will commence on the site of the London College of Communication after the College has moved to its new building within phase two and will take a further four years to complete with an estimate completion in 2030. This is expected to increase demand on the bus network in the surrounding area.

#### 4) OPERATIONAL CONSIDERATIONS - continued

4.6) The Canada Water Masterplan is a partnership between British Land, Southwark Council and the local community to create an outstanding new town centre for Southwark. Canada Water is identified in the Mayor's London Plan as an Opportunity Area (OA). The Canada Water Masterplan covers 53 acres and is expected deliver up to 3,000 new homes, two million square foot of workspace and one million square foot of retail, leisure, entertainment and community space including proposed health and social infrastructure and educational uses for all ages. Details include the following:

The site includes Surrey Quays Shopping Centre, Surrey Quays Leisure Park, the Printworks and the former Dock Offices courtyard.

Phase 1 of the masterplan is already under construction and is expected to be complete in 2024.

Construction work will be carried out in phases over a period of approximately 15 years. Therefore, the whole masterplan is expected to be complete by the mid-2030s.

<sup>\*12</sup> acres of new open space, including a 3.5-acre park, a new town square, the first new high street in London for 100 years and 16 new streets.

<sup>\*</sup>a new health facility

<sup>\*</sup>a new police hub.

<sup>\*</sup> three new buildings which will include 265 new homes, a new leisure centre, new public spaces and 330,000 sq ft of workspace. Building A1 will provide both residential and workspace, building A2 will provide workspace and the new leisure centre, both buildings A1 and A2 will provide a small amount of retail at ground floor level and building K1 will be wholly residential.

#### 4) OPERATIONAL CONSIDERATIONS - continued

- 4.7) The central section of the Elizabeth line between Paddington and Abbey Wood opened on 24<sup>th</sup> May 2022 adding nine new stations to the TfL network (Bond Street will open later in 2022). The frequency between Paddington and Abbey Wood is initially 12 trains per hour on Mondays to Saturdays from 0630 to 2300. All services from Reading and Heathrow Airport to Paddington and from Shenfield to Liverpool Street operating as TfL Rail are rebranded to the Elizabeth line. The Elizabeth line will operate as three separate railways until autumn 2022 as follows:
  - 1. Reading/Heathrow Airport to Paddington (existing mainline station)
  - 2. Paddington (new Elizabeth line station) via Liverpool Street (new Elizabeth line station) to Abbey Wood
  - 3. Liverpool Street (existing mainline station) to Shenfield

From autumn 2022, services from Reading and Heathrow Airport will operate through to Abbey Wood and services from Shenfield will operate through to Paddington as they will connect with central tunnels. The frequency between Paddington and Whitechapel will be increased to 22 trains per hour during peak times.

By May 2023, the separate sections of the Elizabeth line will be fully connected and services will run to the final timetable. The frequency between Paddington and Whitechapel will be increased to 24 trains per hour during peak times.

There is potential for a change in passenger demand on Route Nos. 1 & N11 once the Elizabeth line becomes fully operational. A review, post opening of the Elizabeth line, will be undertaken if required.

- 5) ROUTE RECORD, CURRENT PERFORMANCE, QSI BY TIME OF DAY, IBUS MILEAGE & QSI POINTS
- 5.1) ROUTE RECORD
  As per Busnet printout.
- 5.2) CURRENT PERFORMANCE As per current print out.
- 5.3) QSI BY TIME OF DAY As per current print out.
- 5.4) IBUS MILEAGE & QSI POINTS As per current print out.

#### **LONDON BUSES - ROUTE DESCRIPTION**

# ROUTE 1: Hampstead Heath, South End Green - Canada Water Station

#### STREETS TRAVERSED

Towards Canada Water Station: South End Road, South End Green [eastern Arm], Constantine Road, Pond Street, Haverstock Hill, Rosslyn Hill, Pond Street, Haverstock Hill, Chalk Farm Road, Castlehaven Road, Hawley Road, Camden Street, Camden Road, Bayham Street, Crowndale Road, Eversholt Street, Upper Woburn Place, Euston Square, Eversholt Street, Tavistock Square, Upper Woburn Place, Woburn Place, Tavistock Square, Southampton Row, Russell Square, Woburn Place, Southampton Row, High Holborn, Kingsway, Aldwych, Kingsway, Aldwych, Lancaster Place, Upper Ground, Waterloo Road, Stamford Street, Cornwall Road, Exton Street, Waterloo Road, St George's Circus, London Road, Elephant and Castle, New Kent Road, Bricklayer's Arms Roundabout, Tower Bridge Road, Grange Road, Southwark Park Road, Galleywall Road, Southwark Park Road, Galleywall Road, Rotherhithe New Road, Rotherhithe Old Road, Lower Road, Surrey Quays Road, Canada Water Bus Station, Surrey Quays Road, Lower Road, Surrey Quays Road, Canada Water Bus Station

Towards Hampstead Heath, South End Green: Canada Water Bus Station, Surrey Quays Road, Lower Road, Surrey Quays Shopping Centre Access Road, Deal Porters Way, Deal Porters Wa, Redriff Road, Lower Road, Rotherhithe New Road, Galleywall Road, Southwark Park Road, Grange Road, Tower Bridge Road, Grange Road, Tower Bridge Road, Bricklayer's Arms Roundabout, Bricklayer's Arms, New Kent Road, Elephant and Castle, London Road, St George's Circus, Westminster Bridge Road, Waterloo Road, Tenison Way Bus Station, Tenison Way, Concert Hall Approach, Waterloo Road, Lancaster Place, Aldwych, Kingsway, Southampton Row, High Holborn, Kingsway, Southampton Row, Russell Square, Woburn Place, Tavistock Square, Upper Woburn Place, Euston Square, Eversholt Street, Camden High Street, Greenland Road, Camden High Street, Chalk Farm Road, Haverstock Hill, Rosslyn Hill, Pond Street, South End Road, South End Green [eastern Arm], Constantine Road, Pond Street, South End Road

#### **AUTHORISED STANDS, CURTAILMENT POINTS, & BLIND DESCRIPTIONS**

Please note that only stands, curtailment points, & blind descriptions as detailed in this contractual document may be used.

#### Hampstead Heath, South End Green [west]

Public stand for two buses on east side of South End Road, commencing 2 metres north of junction with Pond Street and extending 20 metres north.

Buses proceed from South End Road, South End Green [eastern Arm], Constantine Road, Pond Street, South End Road to stand.

Set down in South End Road, At Stop X (37391 - South End Green).

AVAILABILITY: At any time.

OPERATING RESTRICTIONS: No more than 2 buses on Route 1 should be

scheduled to stand at any one time.

MEAL RELIEFS:

No meal relief vehicles to stand at any time.

FERRY VEHICLES:

No ferry vehicles to park on stand at any time.

BLIND DISPLAY: Hampstead Heath.

#### Aldwych, East Arm

AVAILABILITY: At any time.

OPERATING RESTRICTIONS: Turning location only

MEAL RELIEFS: No meal relief vehicles to stand at any time. FERRY VEHICLES: No ferry vehicles to park on stand at any time.

BLIND DISPLAY: Aldwych.

#### Waterloo, Concert Hall Approach

Public stand for 3 buses in marked bays on north side of Concert Hall Approach.

MEAL RELIEFS: No meal relief vehicles to stand at any time. FERRY VEHICLES: No ferry vehicles to park on stand at any time.

BLIND DISPLAY: Waterloo.

OTHER INFORMATION: Unscheduled curtailments only.

#### Elephant & Castle, Lambeth Road

OPERATING RESTRICTIONS: Unscheduled curtailments only

MEAL RELIEFS: No meal relief vehicles to stand at any time. FERRY VEHICLES: No ferry vehicles to park on stand at any time.

BLIND DISPLAY: Elephant&Castle.

#### **Elephant & Castle**

OPERATING RESTRICTIONS: Unscheduled curtailments only

MEAL RELIEFS: No meal relief vehicles to stand at any time. FERRY VEHICLES: No ferry vehicles to park on stand at any time.

BLIND DISPLAY: Elephant&Castle.

#### **Bricklayers Arms, Bartholomew Street**

Public stand for two buses on south side of Bartholomew Street, commencing opposite number 21 and extending 24 metres east.

MEAL RELIEFS: No meal relief vehicles to stand at any time. FERRY VEHICLES: No ferry vehicles to park on stand at any time.

BLIND DISPLAY: Bricklayers Arms.

OTHER INFORMATION: Unscheduled curtailments only.

#### **Surrey Quays Station**

OPERATING RESTRICTIONS: Unscheduled curtailments only

MEAL RELIEFS: No meal relief vehicles to stand at any time. FERRY VEHICLES: No ferry vehicles to park on stand at any time.

BLIND DISPLAY: Surrey Quays.

#### **Southwark Park Road**

OPERATING RESTRICTIONS: Unscheduled curtailments only

MEAL RELIEFS: No meal relief vehicles to stand at any time. FERRY VEHICLES: No ferry vehicles to park on stand at any time.

BLIND DISPLAY: Southwark Park Road.

#### **Canada Water Bus Station**

Private stand for four buses in 3 portions in bus station on the western side of Surrey Quays Road, north of the junction with Deal Porters Way.

- 1 For one bus on south side of bus station, opposite Bus Stop B1, extending 12 metres north.
- 2 For two buses on south side of bus station, opposite Bus Stop B2, extending 24 metres north.
- 3- For one bus on south side of bus station, opposite Bus Stops C extending 12 metres north.

Buses proceed from Canada Water Bus Station, Surrey Quays Road, Lower Road, Surrey Quays Road, Canada Water Bus Station to stand.

Set down in Canada Water Bus Station, at Alighting Point Stop D (BP2390 - Canada Water Bus Station) and pick up in Canada Water Bus Station, at Stop C (BP2391 - Canada Water Bus Station).

AVAILABILITY: At any time.

OPERATING RESTRICTIONS: No more than 2 buses on Route 1 should be

scheduled to stand at any one time.

MEAL RELIEFS: No meal relief vehicles to stand at any time. FERRY VEHICLES: No ferry vehicles to park on stand at any time.

BLIND DISPLAY: Canada Water.

OTHER INFORMATION: Buses on route 1 should use the stand located

opposite bus stop B2. LBSL toilet facilities

available 24 hours a day.

#### **LONDON BUSES - ROUTE DESCRIPTION**

# ROUTE N1: Tottenham Court Road Station - Thamesmead, Boiler House

#### **STREETS TRAVERSED**

Towards Thamesmead, Boiler House: Earnshaw Street, New Oxford Street, Bloomsbury Way, Vernon Place, Southampton Row, Kingsway, Aldwych, Lancaster Place, Waterloo Bridge, Waterloo Road, St George's Circus, London Road, Elephant and Castle. New Kent Road. Bricklaver's Arms Roundabout. Tower Bridge Road. Grange Road, Southwark Park Road, Galleywall Road, Rotherhithe New Road, Rotherhithe Old Road, Lower Road, Surrey Quays Shopping Centre Access Road, Deal Porters Wa, Redriff Road, Lower Road, Evelyn Street, Creek Road, Greenwich Church Street, College Approach, King William Walk, Romney Road, Trafalgar Road, Woolwich Road, Horn Lane Roundabout, Woolwich Road, Woolwich Church Street, Woolwich High Street, John Wilson Street, Castile Road, Monk Street, Calderwood Street, Thomas Street, Woolwich New Road, Plumstead Road, Plumstead High Street, Bostall Hill, Basildon Road, Mcleod Road, Harrow Manor Way, Harrow Manor Way Roundabout, Harrow Manor Way, Carlyle Road, Boiler House Roundabout, Crossway, Summerton Way Roundabout, Crossway, Central Way, Thamesmere Drive Roundabout, Central Way, Thamesmere Drive Roundabout, Thamesmere Drive, Turning Circle, Thamesmere Drive, Thamesmere Drive Roundabout, Bentham Road, Boiler House Roundabout, Carlyle Road, Harrow Manor Way, Carlyle Road

Towards Tottenham Court Road Station: Carlyle Road, Boiler House Roundabout, Bentham Road, Thamesmere Drive Roundabout, Thamesmere Drive, Turning Circle, Thamesmere Drive, Thamesmere Drive Roundabout, Central Way, Greenhaven Drive Roundabout, Crossway, Summerton Way Roundabout, Crossway, Boiler House Roundabout, Carlyle Road, Harrow Manor Way, Lensbury Way Roundabout, Harrow Manor Way, Mcleod Road, Basildon Road, Bostall Hill, Plumstead High Street, Plumstead Road, Beresford Street, Woolwich High Street, Woolwich Church Street, Woolwich Road, Trafalgar Road, Romney Road, Nelson Road, Greenwich Church Street, Creek Road, Evelyn Street, Bestwood Street, Bush Road, Rotherhithe New Road, Galleywall Road, Southwark Park Road, Grange Road, Tower Bridge Road, Bricklayer's Arms Roundabout, Bricklayer's Arms, New Kent Road, Elephant and Castle, London Road, St George's Circus, Westminster Bridge Road, Waterloo Road, Tenison Way Bus Station, Tenison Way, Waterloo Road, Waterloo Bridge, Lancaster Place, Aldwych, Kingsway, High Holborn, St Giles High Street, Earnshaw Street

#### **AUTHORISED STANDS, CURTAILMENT POINTS, & BLIND DESCRIPTIONS**

Please note that only stands, curtailment points, & blind descriptions as detailed in this contractual document may be used.

#### **Tottenham Court Road Stn, Earnshaw Street**

Public stand for three buses on west side of Earnshaw Street, opposite centre line of Bucknall Street and extending 28 metres south.

Buses proceed from Earnshaw Street to stand.

Set down in Earnshaw Street, at Alighting Point (BP883 - Tottenham Court Road) and pick up in New Oxford Street, at Stop Z (14456 - New Oxford Street).

AVAILABILITY: At any time.

OPERATING RESTRICTIONS: No more than 2 buses on Route N1 should be

scheduled to stand at any one time.

MEAL RELIEFS: No meal relief vehicles to stand at any time. FERRY VEHICLES: No ferry vehicles to park on stand at any time.

BLIND DISPLAY: Tottenham Court Road.

OTHER INFORMATION: No more than two buses on Route No. N1 should

be scheduled to stand at any one time.

#### Aldwych, East Arm (from Thamesmead, Boiler House)

Buses proceed from Aldwych, Strand, Melbourne Place, Aldwych.

Set down in Aldwych, At Stop F (36599 - Aldwych / Kingsway) and pick up in Aldwych, At Stop S (BP6517 - Aldwych / Drury Lane).

AVAILABILITY: At any time

OPERATING RESTRICTIONS: **Turning Point Only - Buses must not stand**MEAL RELIEFS: No meal relief vehicles to stand at any time.

FERRY VEHICLES: No ferry vehicles to park on stand at any time.

BLIND DISPLAY: Aldwych.

#### Waterloo, Concert Hall Approach (from Thamesmead, Boiler House)

Public stand for 3 buses in marked bays on north side of Concert Hall Approach.

Buses proceed from Tenison Way Bus Station, York Road, Chicheley Street, Belvedere Road, Concert Hall Approach to stand.

Set down in Tenison Way, at Stop K (BP1619 - Waterloo Station / Tenison Way) and pick up in Waterloo Road, at Stop E (2593 - Waterloo Station / Waterloo Road).

AVAILABILITY: At any time.

OPERATING RESTRICTIONS: Unscheduled curtailments only.

MEAL RELIEFS: No meal relief vehicles to stand at any time. FERRY VEHICLES: No ferry vehicles to park on stand at any time.

BLIND DISPLAY: Waterloo.

#### Elephant & Castle, Lambeth Road (from Thamesmead, Boiler House)

Buses proceed from London Road, Lambeth Road, St George's Road, Westminster Bridge Road, St George's Circus, London Road.

Set down in London Road, at stop A (BP3718 - Elephant & Castle / London Road) and pick up in London Road, at stop E (26212 - Elephant & Castle / London Road).

AVAILABILITY: At any time.

OPERATING RESTRICTIONS: **Turning Point Only - Buses must not stand**MEAL RELIEFS: No meal relief vehicles to stand at any time.

FERRY VEHICLES: No ferry vehicles to park on stand at any time.

BLIND DISPLAY: Elephant & Castle.

#### **Bricklayers Arms, Bartholomew Street (from Tottenham Court Road Station)**

Public stand for two buses on south side of Bartholomew Street, commencing opposite number 21 and extending 24 metres east.

#### From Tottenham Court Road Station

Buses proceed from New Kent Road, Bricklayer's Arms Roundabout, Great Dover Street, Bartholomew Street to stand.

Set down in New Kent Road, at Stop BC (34289 - Bricklayer's Arms / New Kent Road) and pick up in New Kent Road, at Stop BS (34288 - Bricklayer's Arms / New Kent Road).

#### From THAMESMEAD, BOILER HOUSE

Buses proceed from Tower Bridge Road, Bricklayer's Arms Roundabout, Great Dover Street, Bartholomew Street to stand.

Set down in Tower Bridge Road, at Stop BJ (4610 - Bricklayer's Arms / Tower Bridge Road) and pick up in New Kent Road, at Stop BC (34289 - Bricklayer's Arms / New Kent Road).

AVAILABILITY: At any time.

OPERATING RESTRICTIONS: Unscheduled curtailments only.

MEAL RELIEFS: No meal relief vehicles to stand at any time. FERRY VEHICLES: No ferry vehicles to park on stand at any time.

BLIND DISPLAY: Bricklayer's Arms.

#### **Surrey Quays Station (from Tottenham Court Road Station)**

Buses proceed from Lower Road, Rotherhithe New Road.

Set down in Lower Road, at Stop M (25994 - Lower Road / Surrey Quays Station) and pick up in Rotherhithe New Road, at Stop Q (BP2413 - Warndon Street).

AVAILABILITY: At any time.

OPERATING RESTRICTIONS: **Turning Point Only - Buses must not stand**MEAL RELIEFS: No meal relief vehicles to stand at any time.

FERRY VEHICLES: No ferry vehicles to park on stand at any time.

BLIND DISPLAY: Surrey Quays.

#### **Greenwich, Cutty Sark (from Tottenham Court Road Station)**

Public stand for two buses on east side of King William Walk, commencing 3 metres north of a point opposite the centre of Turnpin Lane and extending 23 metres north.

#### From Tottenham Court Road Station

Buses proceed from Creek Road, Greenwich Church Street, College Approach, King William Walk to stand.

Set down in Creek Road, at Stop A (BP2672 - Greenwich Tn Ctr / Cutty Sark Stn) and pick up in Greenwich Church Street, at Stop B (25906 - Greenwich Church Street).

#### From THAMESMEAD, BOILER HOUSE

Buses proceed from Greenwich Church Street, College Approach, King William Walk to stand.

Set down in Greenwich Church Street, at Stop B (25906 - Greenwich Church Street) and pick up in Romney Road, at Stop F (8624 - National Maritime Museum).

AVAILABILITY: At any time.

OPERATING RESTRICTIONS: Unscheduled curtailments only.

MEAL RELIEFS: No meal relief vehicles to stand at any time. FERRY VEHICLES: No ferry vehicles to park on stand at any time.

BLIND DISPLAY: Greenwich, Cutty Sark.

#### Charlton, Anchor & Hope Lane (from Tottenham Court Road Station)

Public stand for two buses on east side of Anchor & Hope Lane, commencing 89 metres south of and opposite Bugsbys Way extending 20 metres north.

#### From Tottenham Court Road Station

Buses proceed from Woolwich Road, Anchor and Hope Lane to stand.

.

#### From THAMESMEAD, BOILER HOUSE

Buses proceed from Woolwich Road, Anchor and Hope Lane to stand.

Set down in Woolwich Road, at Alighting Point (18828 - Charlton Station / Woolwich Road) and pick up in Woolwich Road, at Stop E (26701 - Charlton Station / Woolwich Road).

AVAILABILITY: At any time.

OPERATING RESTRICTIONS: Unscheduled curtailments only.

MEAL RELIEFS: No meal relief vehicles to stand at any time. FERRY VEHICLES: No ferry vehicles to park on stand at any time.

BLIND DISPLAY: Charlton.

OTHER INFORMATION: Request stops are sited in Gallions Road and

Bugsbys Way.

#### **Woolwich Arsenal Station (from Tottenham Court Road Station)**

Buses proceed from Woolwich New Road, Vincent Road, Burrage Road, Plumstead Road.

Set down in Woolwich New Road, Q (BP5480 - Woolwich Arsenal Station) and pick up in Plumstead Road, at Stop D (BP4397 - Woolwich Station).

AVAILABILITY: At any time.

OPERATING RESTRICTIONS: Turning Point Only - Buses must not stand
MEAL RELIEFS: No meal relief vehicles to stand at any time.
FERRY VEHICLES: No ferry vehicles to park on stand at any time.
BLIND DISPLAY: Woolwich.

#### Plumstead Station (from Tottenham Court Road Station)

Public stand for one bus commencing 9 metres south east from lamp standard 15N1136 and extending 55 metres south east.

Buses proceed from Plumstead Road, Pettman Crescent, Plumstead Road to stand. Set down in Plumstead Road, at Stop C (R0385 - Maxey Road) and pick up in Plumstead Road, at Stop WM (36510 - Plumstead Road / Plumstead Station).

AVAILABILITY: At any time.

OPERATING RESTRICTIONS: Unscheduled curtailments only.

MEAL RELIEFS: No meal relief vehicles to stand at any time. FERRY VEHICLES: No ferry vehicles to park on stand at any time.

BLIND DISPLAY: Plumstead Station.

### **Abbey Wood Station (from Tottenham Court Road Station)**

Buses proceed from Harrow Manor Way.

Set down in Harrow Manor Way, at stop A (33045 - Harrow Manorway / Lensbury Way) and pick up in Harrow Manorway, at stop B (33040 - Harrow Manorway / Yarnton Way).

AVAILABILITY: At any time.

OPERATING RESTRICTIONS: **Turning Point Only - Buses must not stand**MEAL RELIEFS: No meal relief vehicles to stand at any time.

FERRY VEHICLES: No ferry vehicles to park on stand at any time.

BLIND DISPLAY: Abbey Wood.

#### **Thamesmead, Boiler House**

Public stand for up to 2 buses in lay-by at Stop 34918 on west side of Carlyle Road commencing approximately 55 metres south of Boiler House Roundabout.

Buses proceed from Bentham Road, Boiler House Roundabout, Carlyle Road, Harrow Manor Way, Carlyle Road to stand.

Set down in Bentham Road, SC (35926 - Titmuss Avenue) and pick up in Bentham Road, SF (35918 - Titmuss Avenue).

AVAILABILITY: At any time.

OPERATING RESTRICTIONS: No more than 2 buses on Route N1 should be

scheduled to stand at any one time.

MEAL RELIEFS: No meal relief vehicles to stand at any time. FERRY VEHICLES: No ferry vehicles to park on stand at any time.

BLIND DISPLAY: Thamesmead.

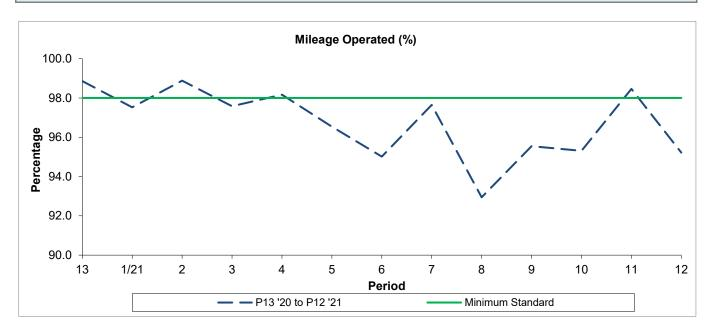
OTHER INFORMATION: Council toilet facilities available 0800-1700 (Mon-

Sat).

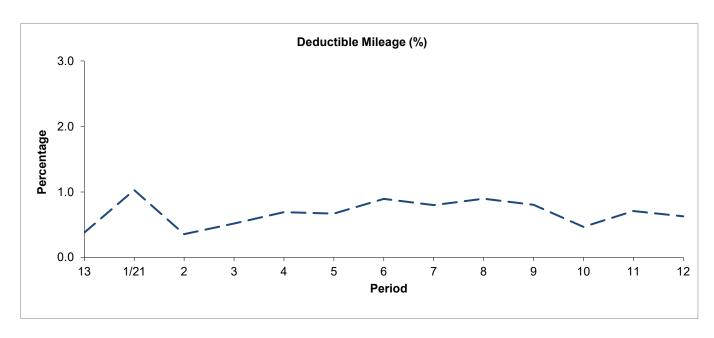


## Route 1

#### Mileage Performance



Period	13	1/21	2	3	4	5	6	7	8	9	10	11	12
P13 '20 to P12 '21	98.86	97.53	98.88	97.58	98.16	96.54	95.02	97.65	92.94	95.54	95.31	98.46	95.22
Minimum Standard	98.00	98.00	98.00	98.00	98.00	98.00	98.00	98.00	98.00	98.00	98.00	98.00	98.00

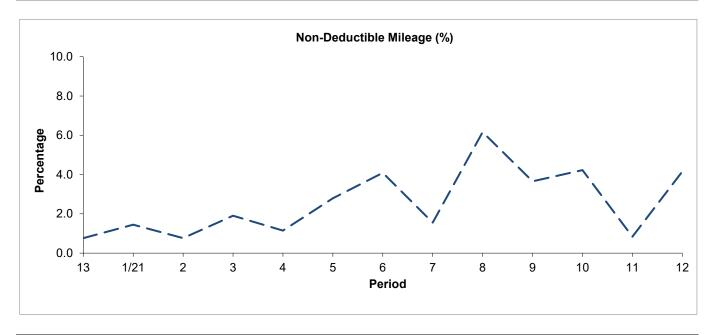


Period	13	1/21	2	3	4	5	6	7	8	9	10	11	12
P13 '20 to P12 '21	0.38	1.03	0.35	0.52	0.69	0.67	0.89	0.80	0.90	0.80	0.47	0.71	0.63



## Route 1

#### Mileage Performance



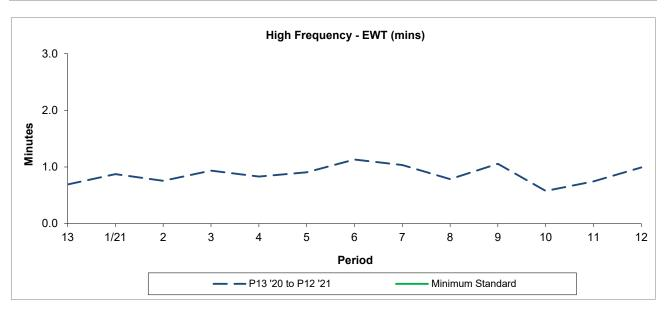
Period	13	1/21	2	3	4	5	6	7	8	9	10	11	12
P13 '20 to P12 '21	0.76	1.45	0.76	1.90	1.15	2.79	4.09	1.55	6.16	3.65	4.22	0.83	4.15

Mileage Performance figures are based on four weeks data

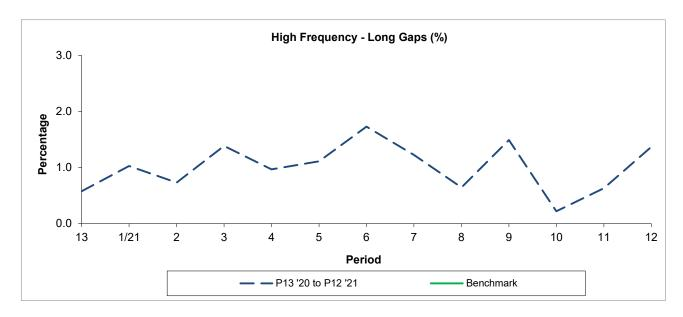


## Route 1

#### **Reliability Performance**



Period	13	1/21	2	3	4	5	6	7	8	9	10	11	12
P13 '20 to P12 '21	0.69	0.87	0.75	0.93	0.83	0.91	1.13	1.03	0.79	1.05	0.58	0.74	0.99
Minimum Standard													

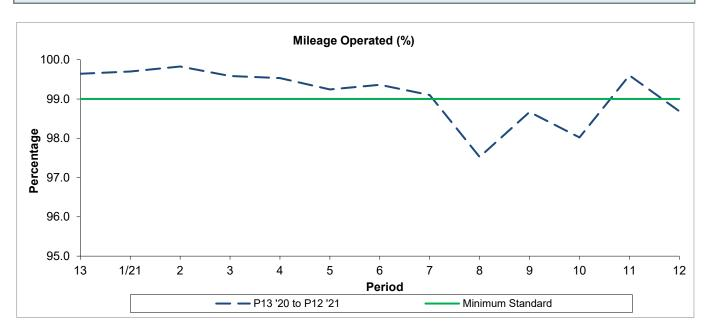


Period	13	1/21	2	3	4	5	6	7	8	9	10	11	12
P13 '20 to P12 '21	0.58	1.03	0.73	1.38	0.97	1.11	1.73	1.23	0.64	1.49	0.22	0.63	1.37
Benchmark													

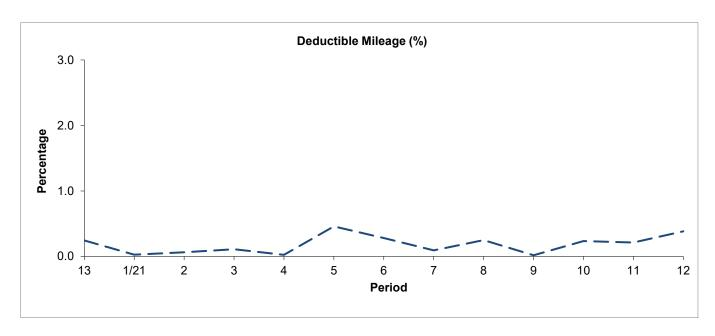


## Route N1

#### Mileage Performance



Period	13	1/21	2	3	4	5	6	7	8	9	10	11	12
P13 '20 to P12 '21	99.64	99.70	99.83	99.58	99.53	99.24	99.36	99.10	97.52	98.67	98.02	99.60	98.69
Minimum Standard	99.00	99.00	99.00	99.00	99.00	99.00	99.00	99.00	99.00	99.00	99.00	99.00	99.00

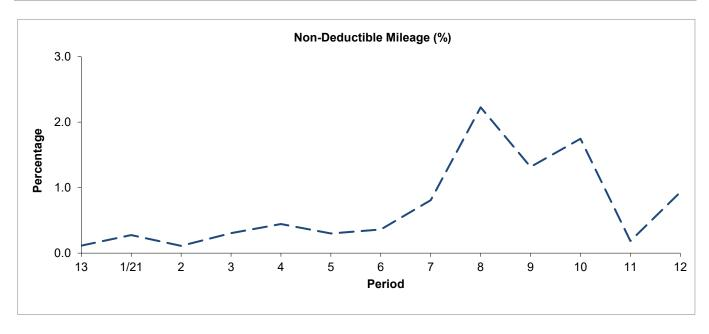


Period	13	1/21	2	3	4	5	6	7	8	9	10	11	12
P13 '20 to P12 '21	0.24	0.03	0.06	0.11	0.02	0.46	0.28	0.09	0.25	0.02	0.23	0.21	0.38



## Route N1

#### Mileage Performance



Period	13	1/21	2	3	4	5	6	7	8	9	10	11	12
P13 '20 to P12 '21	0.11	0.28	0.11	0.31	0.44	0.30	0.36	0.81	2.23	1.32	1.75	0.19	0.93

Mileage Performance figures are based on four weeks data



**Detailed QSI Report** 

## Route 1

### Full iBus results by Time of Day

Quarter 4 / 2021 to Quarter 3 / 2022 (09/01/2021 to 07/01/2022)

### All days

(Day Routes 05:00 - 24:00, Night Routes 00:00 - 05:00)

Time Range	Expected Buses	Observed Buses	Observed Buses (%)	SWT (mins)	EWT (mins)	AWT (mins)	Probability of Waiting < 10 mins (%)	Probability of Waiting 10-20 mins (%)	,	,	Long Gaps (%)	Maximum Gap (mins)
05:00 - 07:00	25,905	24,859	96.0	9.4	0.7	10.1	69.9	22.3	6.8	1.0	1.0	90.6
07:00 - 10:00	78,832	78,264	99.3	4.9	0.7	5.6	86.3	13.2	0.4	0.0	0.6	60.2
10:00 - 13:00	78,673	77,415	98.4	5.1	0.7	5.8	84.4	15.1	0.5	0.0	0.4	50.1
13:00 - 16:00	79,696	77,618	97.4	5.0	0.9	6.0	82.9	15.9	1.0	0.3	1.3	83.8
16:00 - 19:00	80,431	78,491	97.6	4.9	1.0	5.9	83.7	15.0	1.0	0.3	1.4	70.4
19:00 - 22:00	72,744	72,106	99.1	5.4	0.8	6.2	81.9	17.2	0.7	0.2	0.8	69.4
22:00 - 24:00	44,630	44,622	100.0	6.0	0.6	6.5	78.5	20.8	0.7	0.1	0.3	52.8
All Locations Summary	460,911	453,375	98.4	5.2	0.8	6.1	83.2	15.6	1.0	0.2	0.9	90.6

## **Mondays to Fridays**

(Day Routes 05:00 - 24:00, Night Routes 00:00 - 05:00)

Time Range	Expected Buses	Observed Buses	Observed Buses (%)	SWT (mins)	EWT (mins)	AWT (mins)	Probability of Waiting < 10 mins (%)	,	,	,	Long Gaps (%)	Maximum Gap (mins)
05:00 - 07:00	20,579	19,579	95.1	9.1	0.8	9.9	71.4	20.9	6.7	1.0	0.7	90.6
07:00 - 10:00	58,790	58,561	99.6	4.7	0.7	5.5	87.3	12.3	0.4	0.0	0.7	38.7
10:00 - 13:00	56,578	55,385	97.9	5.0	0.7	5.7	85.3	14.1	0.5	0.1	0.5	50.1
13:00 - 16:00	57,792	56,041	97.0	4.9	1.0	5.9	83.9	14.8	1.0	0.3	1.4	82.9
16:00 - 19:00	58,242	56,596	97.2	4.8	1.1	5.8	84.4	14.2	1.1	0.3	1.6	70.4
19:00 - 22:00	51,461	51,168	99.4	5.3	0.8	6.1	82.5	16.6	0.8	0.2	0.8	69.4
22:00 - 24:00	31,053	30,893	99.5	5.9	0.6	6.6	78.2	21.0	0.8	0.1	0.3	52.8
All Locations Summary	334,495	328,223	98.1	5.1	0.9	6.0	84.1	14.7	1.0	0.2	1.0	90.6

### **Saturdays**

(Day Routes 05:00 - 24:00, Night Routes 00:00 - 05:00)

Time Range	Expected Buses	Observed Buses	Observed Buses (%)	SWT (mins)	EWT (mins)	AWT (mins)	Probability of Waiting < 10 mins (%)		Probability of Waiting 20-30 mins (%)		Long Gaps (%)	Maximum Gap (mins)
05:00 - 07:00	3,118	3,042	97.6	11.4	0.5	12.0	59.6	29.3	9.5	1.7	1.0	60.2
07:00 - 10:00	9,878	9,725	98.5	5.6	0.5	6.1	83.3	16.5	0.3	0.0	0.1	42.6
10:00 - 13:00	11,023	11,013	99.9	5.0	0.6	5.6	85.8	14.0	0.2	0.0	0.2	34.5
13:00 - 16:00	10,829	10,551	97.4	5.0	1.1	6.1	81.8	16.4	1.2	0.5	1.7	83.8
16:00 - 19:00	10,920	10,738	98.3	5.0	0.9	5.9	84.1	15.0	0.8	0.1	0.9	55.3
19:00 - 22:00	9,939	9,828	98.9	5.4	0.7	6.1	82.0	17.4	0.5	0.1	0.4	59.2
22:00 - 24:00	6,096	6,082	99.8	6.0	0.6	6.5	78.4	21.0	0.6	0.0	0.2	35.9
All Locations Summary	61,803	60,979	98.7	5.4	0.8	6.1	82.6	16.3	0.9	0.2	0.8	83.8

## **Sundays and Bank Holidays**

(Day Routes 05:00 - 24:00, Night Routes 00:00 - 05:00)

Time Range	Expected Buses	Observed Buses	Observed Buses (%)	SWT (mins)	EWT (mins)	AWT (mins)	Probability of Waiting < 10 mins (%)	Probability of Waiting 10-20 mins (%)	Probability of Waiting 20-30 mins (%)		Long Gaps (%)	Maximum Gap (mins)
05:00 - 07:00	2,208	2,238	101.4	10.1	0.3	10.3	66.1	29.3	4.1	0.5	4.3	38.7
07:00 - 10:00	10,164	9,978	98.2	6.7	0.5	7.2	74.8	24.3	0.8	0.1	0.1	60.2
10:00 - 13:00	11,072	11,017	99.5	6.0	0.6	6.6	77.7	21.6	0.7	0.0	0.1	29.6
13:00 - 16:00	11,075	11,026	99.6	6.0	0.6	6.6	77.6	21.8	0.6	0.1	0.3	59.9
16:00 - 19:00	11,269	11,157	99.0	6.0	0.5	6.5	78.2	21.2	0.6	0.1	0.3	42.2
19:00 - 22:00	11,344	11,110	97.9	5.9	0.7	6.7	77.9	21.0	0.8	0.2	0.6	54.0
22:00 - 24:00	7,481	7,647	102.2	6.0	0.4	6.4	80.1	19.6	0.3	0.0	0.1	41.1
All Locations Summary	64,613	64,173	99.3	6.1	0.6	6.7	77.3	21.8	0.8	0.1	0.4	60.2

**Detailed QSI Report** 

## **Route N1**

## Full iBus results by Time of Day

Quarter 4 / 2021 to Quarter 3 / 2022 (09/01/2021 to 07/01/2022)

## All days

(Day Routes 05:00 - 24:00, Night Routes 00:00 - 05:00)

Time Range	Expected Buses	Observed Buses	Observed Buses (%)	Linked Buses (%)	On Time (%)	Non Arrival / Not Linked (%)	Early (%)	Late (%)
00:00 - 05:00	78,757	78,233	99.3	99.1	92.7	0.8	0.5	6.0
<b>All Locations Summary</b>	78,757	78,233	99.3	99.1	92.7	0.8	0.5	6.0

## **Mondays to Fridays**

(Day Routes 05:00 - 24:00, Night Routes 00:00 - 05:00)

Time Range	Expected Buses	Observed Buses	Observed Buses (%)	Linked Buses (%)	On Time (%)	Non Arrival / Not Linked (%)	Early (%)	Late (%)
00:00 - 05:00	48,986	48,675	99.4	99.3	94.2	0.6	0.4	4.9
All Locations Summary	48,986	48,675	99.4	99.3	94.2	0.6	0.4	4.9

## **Saturdays**

(Day Routes 05:00 - 24:00, Night Routes 00:00 - 05:00)

Time Range	Expected Buses	Observed Buses	Observed Buses (%)	Linked Buses (%)	On Time (%)	Non Arrival / Not Linked (%)	Early (%)	Late (%)
00:00 - 05:00	14,053	13,946	99.2	99.0	91.7	0.9	0.6	6.8
<b>All Locations Summary</b>	14,053	13,946	99.2	99.0	91.7	0.9	0.6	6.8

## **Sundays and Bank Holidays**

(Day Routes 05:00 - 24:00, Night Routes 00:00 - 05:00)

Time Range	Expected Buses	Observed Buses	Observed Buses (%)	Linked Buses (%)	On Time (%)	Non Arrival / Not Linked (%)	Early (%)	Late (%)
00:00 - 05:00	15,718	15,612	99.3	98.7	90.2	1.3	0.7	7.8
<b>All Locations Summary</b>	15,718	15,612	99.3	98.7	90.2	1.3	0.7	7.8

#### **Transport for London - Live Mileage List**

Route: 1

Service Change: 51565 Date: 21/08/2021 Hampstead Heat Wa

Reason for Issue

#### QSI points are highlighted.

		OUT DIRECTION		
Timing Point Code	Stop Number	Stop Name	Metres	Miles
HHTHSE	29927	Royal Free Hospital	ivieties	IVIIIES
ПППЭЕ	12053	Rosslyn Hill	214	0.13
	12058	Haverstock Hill / Pond Street	214	0.15
BZPKSN	12060	Belsize Park Station	233	0.13
DZPKSIN	BP2006	Downside Crescent	138	0.14
	34953	Upper Park Road	212	0.09
	37435	Haverstock Hill / Steele's Village	389	0.13
CHFMSN	37436	Chalk Farm Station	297	0.18
CHEIVISIN	11994	Chalk Farm Road / Morrisons	354	0.18
	33259	Hawley Road	527	0.22
	33096	Camden Gardens	220	0.33
CDTNSN	3517	Camden Town Station / Camden Street	226	0.14
CDTNSN	33288	Camden Town Station / Bayham Street	241	0.14
	36859	Pratt Street	221	0.13
	666	Mornington Cres Stn / Camden Tn Library	411	0.14
	8343	Aldenham Street	405	0.25
EUSTES	8341	Euston Station	339	0.23
EUSTES	750	Upper Woburn Place	229	0.21
	1103		255	0.14
	8438	Tavistock Square Russell Square	255	0.18
	8437	•	321	0.13
	25599	Southampton Row Southampton Row / Theobald's Road	208	0.20
HOLBSN	26425		356	0.13
AWCHWA	BP6517	Kingsway / Holborn Station Aldwych / Drury Lane	561	0.22
AVVCHVVA	1835	Waterloo Bridge / South Bank	649	0.33
WLOOWR	2593	Waterloo Station / Waterloo Road	505	0.40
WLOOOV	1047	The Old Vic	304	0.31
WLOOOV	2597	St George's Circus	297	0.19
ELEFLN	26212	Elephant & Castle / London Road	541	0.18
ELEFLIN	26747	Elephant & Castle / New Kent Road	246	0.34
	2574	Rodney Place	312	0.13
	34289	Bricklayer's Arms / New Kent Road	474	0.19
	34290	Bricklayer's Arms / Tower Bridge Road	373	0.23
	1206	Griggs Place	250	0.16
	13644	Fendall Street	189	0.12
	1130	Spa Road	171	0.12
GRRDDR	13647	Alscot Road	189	0.12
GRADDIA	13649	Harris Academy	273	0.17
SPKRSJ	26204	Southwark Park Road / St James's Road	371	0.23
21 1/1/23	26206	Anchor Street	319	0.20
	26208	Lynton Road	220	0.20
	1211	Galleywall Road / South Bermondsey Stn	210	0.14
	1211	Beamish House	171	0.13
	13626	Corbetts Lane	272	0.11
	33452	Warndon Street	217	0.17
SRQYSN	33453	Surrey Quays Station	401	0.15
JIQIJI	2216	Rotherhithe Police Station	386	0.23
CANWBS	BP2390	Canada Water Bus Station	462	0.24
C 11 DO	2. 2330	- Canada Tratar Dus Station	.02	0.23

Total Route Mileage - Out Direction 14596 9.07

Metres Miles

Mileages in purple font have been extracted from Route No. 168
FINAL MILEAGE TO BE CONFIRMED

th, South End Green - Canada ter Bus Station□	Tranche 845
,	New Contract

		BACK DIRECTION		
Timing Point				
Code	Stop Number	Stop Name	Metres	Miles
CANWBS	BP2391	Canada Water Bus Station		
	25923	Rotherhithe Police Station	465	0.29
	40071	Surrey Quays Shopping Centre	384	0.24
SRQYSN	13668	Surrey Quays Station	121	0.08
	BP2413	Warndon Street	553	0.34
	13627	Corbetts Lane	357	0.22
	1213	Rotherhithe New Rd / Sth Bermondsey Stn	302	0.19
	13660	Lynton Road	248	0.15
	26207	Anchor Street	195	0.12
SPKRSJ	26205	Southwark Park Road / St James's Road	289	0.18
	13650	Reverdy Road	348	0.22
GRRDDR	13648	Alscot Road	395	0.25
	1129	Spa Road	304	0.19
	1208	Grange Road / Caledonian Market	371	0.23
	4610	Bricklayer's Arms / Tower Bridge Road	182	0.11
	34288	Bricklayer's Arms / New Kent Road	515	0.32
	2573	Rodney Place	314	0.20
	33627	Elephant & Castle / New Kent Road	295	0.18
ELEFLN	BP3718	Elephant & Castle / London Road	266	0.17
	2596	St George's Circus	580	0.36
WLOOOV	1048	The Old Vic	204	0.13
WLOOTW	BP1619	Waterloo Station / Tenison Way	493	0.31
	25893	Waterloo Bridge / South Bank	236	0.15
AWCHLP	36886	Lancaster Place	532	0.33
	36599	Aldwych / Kingsway	316	0.20
HOLBSN	20908	Holborn Station	473	0.29
	477	Southampton Row / Theobald's Road	331	0.21
	BP5646	Russell Square Station	517	0.32
	29055	Tavistock Square	288	0.18
	R0739	Upper Woburn Place / Euston Road	229	0.14
EUSTES	8342	Euston Station / Eversholt Street	249	0.15
	8344	Aldenham Street	368	0.23
	667	Mornington Cr Stn / Camden Tn Library	342	0.21
	1280	Camden High Street	305	0.19
CDTNSN	325	Camden Town Station	245	0.15
	33533	Hartland Road / Camden Market	546	0.34
	37171	The Roundhouse	340	0.21
CHFMSN	37162	Chalk Farm Station	207	0.13
	37163	Steele's Road / Steele's Village	362	0.22
	12059	Upper Park Road	461	0.29
BZPKSN	12057	Belsize Park Station	238	0.15
	12054	Rosslyn Hill	323	0.20
	34989	Royal Free Hospital	247	0.15
HHTHSE	37391	South End Green	129	0.08

Total Route Mileage - Back Direction **14465 8.99** Metres Miles

Mileages in purple font have been extracted from Route No. 168 FINAL MILEAGE TO BE CONFIRMED

#### Transport for London - Live Mileage List

Route: N1

Service Change: 61113 Date: 26/02/2022 Tottenham Cou Street/Earnshaw : Aver

Reason for Issue

#### QSI points are highlighted.

iming Point		OUT DIRECTION		
Code TCTRNO	Stop Number 14456	Stop Name New Oxford Street	Metres	Miles
ICIKNO	29844	Museum Street	264	0.16
HOLBSN	26425	Kingsway / Holborn Station	558	0.35
AWCHWA	BP6517	Aldwych / Drury Lane	561	0.35
	1835	Waterloo Bridge / South Bank	721	0.45
WLOOWR	2593	Waterloo Station / Waterloo Road	431	0.27
	1047	The Old Vic	304	0.19
	2597	St George's Circus	297	0.18
ELEFLN	26212	Elephant & Castle / London Road	541	0.34
	26747	Elephant & Castle / New Kent Road	246	0.15
	2574 34289	Rodney Place	312 474	0.19
	34289	Bricklayer's Arms / New Kent Road Bricklayer's Arms / Tower Bridge Road	373	0.29
	1206	Griggs Place	250	0.16
	13644	Fendall Street	189	0.12
	1130	Spa Road	171	0.11
GRRDDR	13647	Alscot Road	189	0.12
	13649	Harris Academy	273	0.17
SPKRSJ	26204	Southwark Park Road / St James's Road	371	0.23
	26206	Anchor Street	319	0.20
	26208	Lynton Road	220	0.14
	1211 1212	Galleywall Road / South Bermondsey Stn	210	0.13
	1212 13626	Beamish House Corbetts Lane	171 272	0.11
	13626 33452	Corbetts Lane Warndon Street	2/2	0.17
	40071	Surrey Quays Shopping Centre	662	0.13
SRQYSN	13668	Surrey Quays Stopping Centre Surrey Quays Station	121	0.41
	25994	Lower Road / Surrey Quays Station	192	0.12
	25922	Lower Road / Plough Way	165	0.10
	25921	Bestwood Street	266	0.17
	2225	Deptford Park School	216	0.13
	2227	Evelyn Street / Grinstead Road	233	0.14
	915	Deptford Fire Station	280	0.17
	25916	Abinger Grove	246	0.15
	BP5455	Sayes Court Estate	265	0.16
	25913	Deptford High Street	250	0.16
	R0724	Macmillan Students Village	254	0.16
	25909 25907	Creekside	290	0.18
	25907 BP2672	Creek Road / Norman Road Greenwich Tn Ctr / Cutty Sark Stn	202 223	0.13
GNCHNM	8624	National Maritime Museum	396	0.14
CIVCITIVIVI	13824	Trafalgar Estate	405	0.25
	13826	Trafalgar Road / Maze Hill	257	0.16
	13828	King William Lane	177	0.11
EGRNVH	34293	Vanbrugh Hill	372	0.23
	18820	Marlton Street	357	0.22
	34284	Kemsing Road	189	0.12
	26703	Rainton Road	392	0.24
	18823	Woolwich Road / Victoria Way	373	0.23
	18825	Woolwich Road / Gallions Road	249	0.15
CHARAH	26701 BP2408	Charlton Station / Woolwich Road Stone Lake Retail Park	215 330	0.13
	26699	Woolwich Road / Charlton Lane	159	0.21
	29851	Greenwich Trust School	226	0.10
	BP6177	Yateley Street	216	0.13
	37977	Warspite Road	285	0.18
	R0563	Frances Street	441	0.27
	26692	Kingsman Street	179	0.11
	35487	Woolwich Ferry	203	0.13
	37259	John Wilson Street / Powis Street	313	0.19
	37149	Thomas Street / Greens End	610	0.38
WOOLAS	BP5480	Woolwich Arsenal Station	214	0.13
	BP5540	Plumstead Road / Woolwich Public Market	330	0.21
DILLINACES	R0385 BP1283	Maxey Road	420	0.26
PLUMSN	BP1283 26625	Plumstead Bus Garage Plumstead Station	275 371	0.17
ABWDSN	26625 1817	Piumstead Station	413	0.25
	26618	Plumstead High Street / Police Station	311	0.20
	9167	Purrett Road	242	0.15
	26613	Plumstead Corner / Church Manorway	180	0.11
	26610	Basildon Road / Bostall Hill	455	0.28
	26608	Cassilda Road	190	0.12
	26606	Bostall Gardens	297	0.18
	26604	Mcleod Road / Bostall Lane	226	0.14
	26602	Greening Street	263	0.16
	35305	Conference Road		0.12
	BP6416	Abbey Wood Station	331	0.21
	33045 34813	Harrow Manorway / Lensbury Way Newacres Library	380 399	0.24
	34813	Carlyle Road / Bentham Road	718	0.25
THMDCP	36531	Poplar Place	332	0.45
	36530	Curlew Close	301	0.21
	37181	Lister Walk	133	0.08
	36676	Manordene Road	461	0.29
	36522	Nickelby Close	394	0.24
	36529	Hoveton Road	285	0.18
	36670	Linton Mead Primary School	353	0.22
	BP1582	Thamesmead Town Centre	545	0.34
		Gallions Reach Health Centre	240	0.15
THMDBC	36668	Odmons reden reducti centre		
THMDBC	35921	Hawksmoor School	224	0.14
	35921 35922	Hawksmoor School Southwood Road	224 254	0.16
THMDBC	35921	Hawksmoor School	224	

ırt Road Station, New Oxford Street - Thamesmead, Titmuss nue/Disraeli Close

Tranche 845

**New Contract** 

TIMIDOC	Timing Point		BACK DIRECTION		
BO748   Southwood Road   306   336667   Gallions Beach Health Centre   289   36667   Gallions Beach Health Centre   289   36669   Linton Mead Primary School   310   36673   Linton Mead Primary School   310   36674   Nickelby Close   227   36677   Lister Walk   343   36674   Nickelby Close   227   36677   Lister Walk   343   343   34412   Newacires Library   646   344		Stop Number	Stop Name	Metres	Mile
35920	THMDDC				
THMOTC					0.19
THMOTC					0.18
	THMDTC				0.18
36674   Nickelby Close   227   36677   Lister Walk   343   36678   Poplar Place   351   36678   Poplar Place   351   351   35406   Carlyfe Road / Crossway   378   34812   Newacres Library   646   33040   Harrow Manorway / Abreb Wood Station   299   33041   Overton Road   200   ABWOSN   33041   Overton Road   200   3506   Conference Road   395   26603   Greening Street   224   26605   Mcleed Road / Bostall Lane   295   26603   Greening Street   224   26605   Mcleed Road / Bostall Lane   295   26607   Bostall Gardens   194   26617   Plunstead Comer / Rockmount Road   457   26617   Plunstead Comer / Rockmount Road   453   26617   Plunstead Comer / Rockmount Road   453   26617   Plunstead Comer / Rockmount Road   453   26617   Plunstead Comer / Rockmount Road   220   26611   Lakedale Road   Plunstead Station   554   34579   Greenwich Community College   245   34584   Punstead Station   554   26693   Albara   256677   Woolwich Public Market   404   416474   26693   Albara   256677   Woolwich Ferry   551   18832   Wuspite Road   411   256677   26693   Albara   25693   Albara	THINDIC				0.19
36675		36673		373	0.23
THMDCF 36677 Luster Walk 343 34812 Newacres Library 646 33406 Carlyle Road / Crosway 378 34812 Newacres Library 646 33001 Harrow Manorway / Tamton Way 404 33041 Overton Road 200 33006 Conference Road 395 26603 Greening Street 224 26605 Mcleod Road / Bostall Lane 295 26603 Greening Street 224 26607 Bostall Cardens 194 26609 Cassida Road 247 39170 Basildon Road / Bostall Lane 295 26607 Plumstead Come / Rockmount Road 453 26617 Plumstead Road / Plumstead Station 554 34579 Greenwich Tomunity College 245 8931 Maxey Road 220 26621 Lakedale Road 204 34579 Greenwich Community College 245 8931 Maxey Road 220 26631 Banarckburn Road 220 36667 Plumstead Road / Plumstead Station 554 34579 Greenwich Community College 245 8931 Maxey Road 247 26667 Plumstead Road / Plumstead Station 554 34579 Greenwich Community College 245 3681 Beresfort SQ / Woolwich Assenal Str. 171 26667 Woolwich Ferry 551 26693 Kingsman Street 507 18834 Prospect Vale 302 18832 Woolwich Ferry 551 18834 Prospect Vale 302 18832 Woolwich Road / Clariton Lane 229 8P2409 Stone Lake Retail Park 156 29687 Ciceley Close 337 14452 Greenwich Trust School 131 14952 Greenwich Road / Charton Lane 229 8P2409 Stone Lake Retail Park 156 14960 Law 18828 Charton Station / Woolwich Road / 229 14960 Stone Lake Retail Park 156 14960 Stone Lake Retail Park 156 15917 Abdration Lane 229 15910 Creekside 225 15915 Part Road 141 15920 Charton Road 142 15920 Charton Road 142 15921 Mariton Street 174 15920 Charton Road 142 15921 Mariton Street 174 15920 Charton Road 142 15921 Mariton Street 174 15920 Charton Road 142 15921 Mariton Street 192 15912 Mariton Street 192 15913 Perform Res Station 192 15913 Perform Res Station 192 15914 Mariton Street 193 15921 Perform Res Station 192 15921 Perform Res Station 192 15921 Perform Res Stati					0.14
THMDCF					0.3
35406	THMDCE				0.2
34812   Newacres Library   646	THIVIDEF				0.2
ABMOSN   35309   Marrow Manorway / Abbey Wood Station   299					0.40
ABWOSN   33309   Harrow Manorway / Abbey Wood station   299		33040		404	0.2
33306   Conference Road   395   26603   Greening Street   224   266067   Bostall Gardens   194   26607   Bostall Gardens   194   26609   Cassilda Road   247   26609   Cassilda Road   247   266117   Plumstead Corner / Rockmunt Road   453   266117   Plumstead Corner / Rockmunt Road   453   266117   Plumstead High Street / The Plumstead Ce   340   26619   Bannockburn Road   220   26621   Lakedale Road   204   26621   Lakedale Road   204   270   Also   206   206   28331   Marey Road   229   2840   Also   248   248   2851   Also   248   248   28667   Greenwich Community College   245   28687   Woolwich Arsenal Stn   171   28687   Woolwich Ferry   551   28532   Warspite Road   341   28667   Cleveley Close   337   28667   Cleveley Close   337   28667   Cleveley Close   337   28422   Woolwich Road / Charlton Lane   229   28667   Cleveley Close   337   34292   Woolwich Road / Charlton Lane   229   28667   Cleveley Close   337   34292   Woolwich Road / Charlton Lane   229   28667   Cleveley Close   337   3493   Woolwich Road / Charlton Lane   229   3409   Stone Lake Retail Park   156   2870   Also   248   2881   Marton Street   174   18822   Rainton Road   209   28811   Woolwich Road / Charlton Lane   229   3401   Kemsing Road   428   3401   Kemsing Road   430   3401   Kemsing Road   431   3429   Tyref Street   224   3401   Kemsing Road   432   3401   Kemsing Road   432   3401   Kemsing Road   432   3401   Kemsing Road   434   3401   Kemsing Road		33042			0.1
26603   Greening Street   224	ABWDSN				0.19
26605   Mclead Road / Bostall Lane   295   26607   Bostall Gardens   194   26609   Cassilda Road   247   26619   Basildon Road / Bostall Hill   186   26617   Plumstead Corner / Rockmount Road   453   26617   Plumstead Corner / Rockmount Road   220   26619   Bannockburn Road   220   26621   Lakedale Road   204   270   Alexandro   Plumstead Station   554   2831   Masew Road   229   2831   Masew Road   229   2831   Masew Road   229   2831   Masew Road   229   2840   Masew Road   229   2850   Masew Road   285   2851   Masew Road   Moolwich Part   251   2852   Moolwich Ferry   551   2853   Masew Road   Moolwich Road   270   2850   Masew Road   285   2851   Masew Road   Masew Road   285   2851   Moolwich Road   Chariton Lane   229   2850   Gareenwich Trust School   131   2852   Masew Road   Masew Road   272   2851   Moolwich Road   Victoria Way   178   2852   Rainton Road   229   2851   Moolwich Road   Victoria Way   178   2852   Masew Road   Masew Road   285   2851   Mastron Street   174   2852   Trafajgar Road   Maze Hill   170   2852   Masew Road   Masew Road   285   2851   Mastron Street   174   2852   Trafajgar Road   Maze Hill   170   2852   Masew Road   Norman Road   299   2851   Masew Road   Norman Road   295   2851   Masew Road   Norman Road   285					0.2
26607					0.1
26609					0.1
26615					0.1
26617		9170	Basildon Road / Bostall Hill	186	0.13
26619			Plumstead Corner / Rockmount Road		0.28
PLUMSN   36510   Plumstead Road   Plumstead Station   554     34579   Greenwich Community College   245     8931   Maxey Road   Plumstead Station   524     8931   Maxey Road   229     WOOLPR   BP4397   Plumstead Road   Vwoolwich Public Market   404     3681   Beresford Sq   Woolwich Public Market   404     26687   Woolwich Ferry   551     26687   Woolwich Ferry   551     18834   Prospect Vale   302     18832   Warspite Road   341     29687   Cleveley Close   337     14452   Greenwich Trust School   131     34292   Woolwich Road   Charlton Lane   229     BP2409   Stone Lake Retail Park   156     CHARAH   18828   Charlton Station   Woolwich Road   272     10439   Woolwich Road   Victoria Way   178     18822   Rainton Road   209     18821   Mariton Station   Woolwich Road   209     18821   Mariton Street   174     19620   Calvert Road   148     EGRNVH   20627   Vanbrugh Hill   170     13829   Tyler Street   224     13827   Trafalgar Road   Maze Hill   170     13827   Trafalgar Road   Maze Hill   170     25906   Greenwich Church Street   214     26707   National Maritime Museum   322     GNCHCH   25906   Greenwich Church Street   224     25911   Creek Road   148     25912   Macmillan Students Village   275     25915   Deptford Park School   430     25916   Creek Road   500     25917   Abinger Grove   342     25918   Deptford Park School   430     25919   Greenwich Church Street   195     25910   Creek Road   Norman Road   299     25911   Rotherhithe New Rd   5th Bermondsey Stn   1213   Rotherhithe New Rd   5th Bermondsey Stn   1213   Rotherhithe New Rd   5th Bermondsey Stn   303     3660   Lynton Road   248     26707   Anchor Street   195     25918   Grange Road   7claidenian Market   371     1213   Rotherhithe New Rd   5th Bermondsey Stn   1213   Rotherhithe New Rd   5th					0.2
PLUMSN   36510   Plumstead Road / Plumstead Station   554   8931   Maxey Road   229					0.14
WOOLPR	DITIMEN				0.1
B931	I. FOINIZIA				0.34
WOOLPR					0.1
3681   Beresford Sq. / Woolwich Arsenal Stn   171   26687   Woolwich Ferry   551   26693   Kingsman Street   507   18834   Prospect Vale   302   302   18832   Warspite Road   341   29687   Cleveley Close   337   Greenwich Trust School   341   29687   Cleveley Close   337   34592   Woolwich Road / Charlton Lane   229   BP2409   Stone Lake Retail Park   156   Charlton Station / Woolwich Road   Charlton Lane   229   Stone Lake Retail Park   156   Charlton Station / Woolwich Road   272   272   274   274   275   2	WOOLPR				0.2
26687		3681	Beresford Sq / Woolwich Arsenal Stn		0.1
18834			Woolwich Ferry		0.3
18832   Warspite Road   341     29687   Cleveley Close   337     14452   Greenwich Trust School   131     34292   Woolwich Road / Charlton Lane   229     BP2409   Stone Lake Retail Park   156     CHARAH   18828   Charlton Station / Woolwich Road   272     10439   Woolwich Road / Ciallions Road   325     29161   Woolwich Road / Victoria Way   178     18822   Rainton Road   209     34401   Kemsing Road   524     18821   Marlton Street   174     19620   Calvert Road   148     EGRNVH   20627   Vanbrugh Hill   170     13829   Tyler Street   224     13825   Trafalgar Road / Maze Hill   425     13825   Trafalgar Road / Maze Hill   425     13825   Trafalgar Road / Maze Hill   425     13825   Trafalgar State   214     25900   Greenwich Church Street   244     25901   Creek Road / Norman Road   299     25912   Macmillan Students Village   275     25915   Deptford High Street   412     25916   Greenwich Church Street   412     25917   Abinger Grove   342     25918   Deptford Fire Station   271     25918   Deptford Fire Station   271     25918   Deptford Fire Station   271     25919   Bestwood Street   303     3638   Bush Road   305     SRQYSN   BP2413   Warndon Street   329     25920   Bestwood Street   303     3660   Lynton Road   248     26207   Anchor Street   329     SPRSS   26205   Southwark Park Road / St James's Road   248     GRRDDR   13669   Reverdy Road   348     GRRDDR   1368   Alsott Road   395     SPLASS   3669   Aldwych / Kingsway   316     HOLBSN   8959   Aldwych / Kingsway   316     HOLBSN   8959   Aldwych / Kingsway   316     HOLBSN   89540   Druy Jane   348					0.3
29687   Cleveley Close   337     14452   Greenwich Trust School   131     34292   Woolwich Road / Charlton Lane   229     BP2409   Stone Lake Retail Park   156     CHARAH   18828   Charlton Station / Woolwich Road   272     10439   Woolwich Road / Ciallions Road   325     29161   Woolwich Road / Victoria Way   178     18822   Rainton Road   209     34401   Kemsing Road   524     18821   Marlton Street   174     19620   Calvert Road   148     19620   Calvert Road   148     EGRNVH   20627   Vanbrugh Hill   170     13829   Tyler Street   224     13827   Trafalgar Estate   214     13825   Trafalgar Estate   214     26707   National Maritime Museum   322     GNCHCH   25906   Greenwich Church Street   244     25910   Creek Road / Norman Road   299     25910   Creek Road / Norman Road   299     25911   Macmillan Students Village   275     25912   Macmillan Students Village   275     25915   Deptford High Street   412     25917   Abinger Grove   342     25918   Deptford Park School   430     25920   Bestwood Street   303     305   SRQYSN   BP2413   Warndon Street   329     13660   Lynton Road   305     SRQYSN   BP2413   Warndon Street   329     1213   Rotherhithe New Rd / Sth Bermondsey Stn   302     12660   Lynton Road   248     26207   Anchor Street   195     5PKRS   26205   Southwark Park Road / St Lames's Road   289     GRRDDR   13648   Alscot Road   395     SPKRS   26205   Southwark Park Road / St Lames's Road   289     25913   Rotherhithe New Rd / Sth Bermondsey Stn   302     1219   Spa Road   268   269     34288   Bricklayer's Arms / Tower Bridge Road   314     4610   Bricklayer's Arms / Tower Bridge Road   314     4610   Bricklayer's Arms / Nower Kent Road   289     2593   Road / Caledonian Market   371     4610   Bricklayer's Arms / Nower Kent Road   295     2596   St George's Circus   580     408   The Old Vic   204     WLOOTW   BP391   Waterloo Station / Tenison Way   493     25893   Waterloo Bridge / South Bank   236     AWCHLP   36886   Lancaster Place   314     4016   Bricklayer's Arms / Nowe Kent Road					0.1
14452   Greenwich Trust School   131   34292   Woolwich Road / Charlton Lane   229   Stone Lake Retail Park   156   15		10032			0.2
May					0.2
BP2409   Stone Lake Retail Park   156					0.0
CHARAH         18828         Charlton Station / Woolwich Road         272           10439         Woolwich Road / Gaillions Road         325           29161         Woolwich Road / Victoria Way         178           18822         Rainton Road         209           34401         Kemsing Road         524           18821         Mariton Street         174           19620         Calvert Road         148           EGRNVH         20627         Vanbrugh Hill         170           13829         Tyler Street         224           13825         Trafalgar Road / Maze Hill         425           26707         National Maritime Museum         322           26707         National Maritime Museum         322           26707         National Maritime Museum         322           25908         Creek Road / Norman Road         299           25910         Creekside         295           25912         Macmilian Students Village         275           25915         Deptford High Street         412           25918         Deptford Fire Station         271           25918         Deptford Fire Station         271           25920         Bestwood Street					0.10
29161   Woolwich Road / Victoria Way   178	CHARAH	18828		272	0.1
18822			Woolwich Road / Gallions Road	325	0.20
34401   Kemsing Road   524					0.1
18821   Martton Street   174     19620   Calvert Road   148     19620   Calvert Road   148     19620   Tolary Hill   170     13829   Tyler Street   224     13825   Trafalgar Road / Maze Hill   425     13825   Trafalgar Estate   214     26707   National Maritime Museum   322     26707   National Maritime Museum   322     25908   Creek Road / Norman Road   299     25910   Creekside   295     25912   Macmillan Students Village   275     25913   Deptford High Street   412     25918   Deptford Fire Station   271     25918   Deptford Fire Station   271     25918   Deptford Fire Station   271     25920   Bestwood Street   303     31638   Bush Road   305     SRQYSN   BP2413   Warndon Street   329     13627   Corbetts Lane   357     13627   Corbetts Lane   357     13660   Lynton Road   248     26207   Anchor Street   195     SPKRSJ   26205   Southwark Park Road / St James's Road   248     26207   Anchor Street   195     SPKRSJ   26205   Southwark Park Road / St James's Road   398     31650   Reverdy Road   348     GRRDDR   13650   Reverdy Road   348     1129   Spa Road   314     4610   Bricklayer's Arms / Tower Bridge Road   314     4610   Bricklayer's Arms / Tower Bridge Road   314     2573   Rodney Place   314     4610   Bricklayer's Arms / Tower Bridge Road   314     2596   St George's Circus   580     2597   Rodney Place   314     4610   Bricklayer's Arms / Tower Bridge Road   324     2573   Rodney Place   314     4610   Bricklayer's Arms / Tower Bridge Road   325     2573   Rodney Place   314     4610   Bricklayer's Arms / Tower Bridge Road   326     2596   St George's Circus   580     36599   Aldwych / Kingsway   316     HOLBSN   495   Aldwych / Kingsway   316					0.1
19620   Calvert Road   148					0.3
EGRNVH         20627         Vanbrugh Hill         170           1829         Tyler Street         224           1825         Trafalgar Road / Maze Hill         425           18825         Trafalgar Estate         214           26707         National Maritime Museum         322           26707         National Maritime Museum         322           GNCHCH         25906         Greenwich Church Street         244           25908         Creek Road / Norman Road         299           25912         Macmillan Students Village         275           25915         Deptford High Street         412           25918         Deptford High Street         412           25918         Deptford Park School         430           25920         Bestwood Street         303           303         BPA13         Warndon Street         329           COYSN         BPA143         Warndon Street         329           26207         Anchor Street         195           31660         Lynton Road         248           26207         Anchor Street         195           SPKRSJ         26205         Southwark Park Road / St James's Road         289           GRRD					0.0
13829 Tyler Street   224   13827 Trafalgar Road / Maze Hill   425   13827 Trafalgar Road / Maze Hill   425   13825 Trafalgar Estate   214   26707 National Maritime Museum   322   26707 National Maritime Museum   322   244   25908 Creek Road / Norman Road   299   25910 Creekside   295   25911   25912 Macmillan Students Village   275   25915 Deptford High Street   412   25918 Deptford High Street   412   25918 Deptford Park School   430   430   25918 Deptford Park School   430   430   25920 Bestwood Street   303   3363 Bush Road   305	EGRNVH				0.1
13825		13829		224	0.14
GNCHCH   25906   Greenwich Church Street   244		13827	Trafalgar Road / Maze Hill	425	0.20
GNCHCH         25906         Greenwich Church Street         244           25908         Creek Road / Norman Road         299           25910         Creekside         295           25912         Macmillan Students Village         275           25915         Deptford High Street         412           25917         Abinger Grove         342           25918         Deptford Fire Station         271           25920         Bestwood Street         303           305         BP2413         Warndon Street         329           13627         Corbetts Lane         357           13660         Lynton Road         248           26207         Anchor Street         195           SPKRSJ         26205         Southwark Park Road / St James's Road         289           GRRDDR         13650         Reverdy Road         348           GRRDDR         13648         Alsoct Road         395           1129         Spa Road         304           1208         Grange Road / Caledonian Market         371           4610         Bricklayer's Arms / Tower Bridge Road         182           2573         Rodney Place         314           33627         <					0.13
25908   Creek Road / Norman Road   299	Chiculani.				0.20
25910   Creekside   295	GNCHCH				0.19
25912   Macmillan Students Village   275					0.1
25915   Deptford High Street   412					0.1
25917					0.20
1224   Deptford Park School   430   25920   Bestwood Street   303   305   30			Abinger Grove		0.2
25920   Bestwood Street   303					0.1
SRQYSN					0.2
SRQYSN         BP2413         Warndon Street         329           13627         Corbetts Lane         357           13660         Lynton Road         248           26207         Anchor Street         195           26207         Anchor Street         195           SPKRSJ         26205         Southwark Park Road / St James's Road         289           GRRDDR         13650         Reverdy Road         348           41129         Spa Road         304           1129         Spa Road         304           4610         Bricklayer's Arms / Tower Bridge Road         182           4510         Bricklayer's Arms / Tower Bridge Road         182           2573         Rodney Place         314           33627         Elephant & Castle / New Kent Road         295           ELEFIN         BP3718         Elephant & Castle / New Kent Road         295           459         St George's Circus         580           1048         The Old Vic         204           WLOOTW         BP1619         Waterloo Station / Tenison Way         493           4WCHLP         36886         Lancaster Place         532           36599         Aldwych / Kingsway         316					0.1
13627   Corbetts Lane   357	SROYSN				0.1
1213	-110(13)4				0.2
13660					0.1
SPKRSJ         26205         Southwark Park Road / St James's Road         289           GRRDDR         13650         Reverdy Road         348           GRRDDR         13648         Alscot Road         395           1129         Spa Road         304           1208         Grange Road / Caledonian Market         371           4610         Bricklayer's Arms / Tower Bridge Road         182           2573         Rodney Place         314           33627         Elephant & Castle / New Kent Road         295           ELEFLN         BP3718         Elephant & Castle / New Kent Road         295           2596         St George's Circus         580           WLOOTW         BP1619         Waterloo Station / Tenison Way         493           WLOOTW         B91619         Waterloo Bridge / South Bank         236           AWCHLP         36886         Lancaster Place         532           AWCHLP         36896         Aldwych / Kingsway         316           HOLBSN         455         Holborn Station         498           B91340         Drury Lane         348				248	0.1
13650   Reverdy Road   348					0.1
GRRDDR         13648         Alscot Road         395           1129         Spa Road         304           1208         Grange Road / Caledonian Market         371           4610         Bricklayer's Arms / Tower Bridge Road         182           34288         Bricklayer's Arms / New Kent Road         515           2573         Rodney Place         314           33627         Elephant & Castle / New Kent Road         295           2596         St George's Circus         580           1048         The Old Vic         204           WLOOTW         BP1519         Waterloo Station / Tenison Way         493           25893         Waterloo Bridge / South Bank         236           AWCHLP         36886         Lancaster Place         532           36599         Aldwych / Kingsway         316           HOLBSN         455         Holborn Station         498           BP1340         Drury Lane         348	SPKRSJ				0.18
1129   Spa Road   304	GRRDDR				0.2
1208   Grange Road / Caledonian Market   371					0.2
A610   Bricklayer's Arms / Tower Bridge Road   182					0.1
34288   Bricklayer's Arms / New Kent Road   515   2573   Rodney Place   314   33627   Elephant & Castle / New Kent Road   295   ELEFLN   BP3718   Elephant & Castle / London Road   266   2596   St George's Circus   580   1048   The Old Vic   204   204   205					0.1
33627   Elephant & Castle / New Kent Road   295			Bricklayer's Arms / New Kent Road	515	0.3
ELEFLN         BP3718         Elephant & Castle / London Road         266           2596         St George's Circus         580           1048         The Old Vic         204           WLOOTW         BP1619         Waterloo Station / Tenison Way         493           25893         Waterloo Bridge / South Bank         236           AWCHLP         36886         Lancaster Place         532           36599         Aldwych / Kingsway         316           HOLBSN         455         Holborn Station         498           BP1340         Drury Lane         348					0.20
2596   St George's Circus   580	E1 EE1				0.1
1048   The Old Vic   204					0.1
WLOOTW         BP1619         Waterloo Station / Tenison Way         493           25893         Waterloo Bridge / South Bank         236           AWCHLP         36886         Lancaster Place         532           36599         Aldwych / Kingsway         316           HOLBSN         455         Holborn Station         498           BP1340         Drury Lane         348					0.1
AWCHLP         25893         Waterloo Bridge / South Bank         236           AWCHLP         36886         Lancaster Place         532           36599         Aldwych / Kingsway         316           HOLBSN         455         Holborn Station         498           BP1340         Drury Lane         348					0.3
36599         Aldwych / Kingsway         316           HOLBSN         455         Holborn Station         498           BP1340         Drury Lane         348		25893		236	0.1
HOLBSN         455         Holborn Station         498           BP1340         Drury Lane         348	AWCHLP				0.3
BP1340 Drury Lane 348					0.20
	HOLBSN				0.3
Total	TCTRES				0.2
Total Route Mileage - Back Direction 26826			Total Route Mileage - Rack Direction	26826	16.6